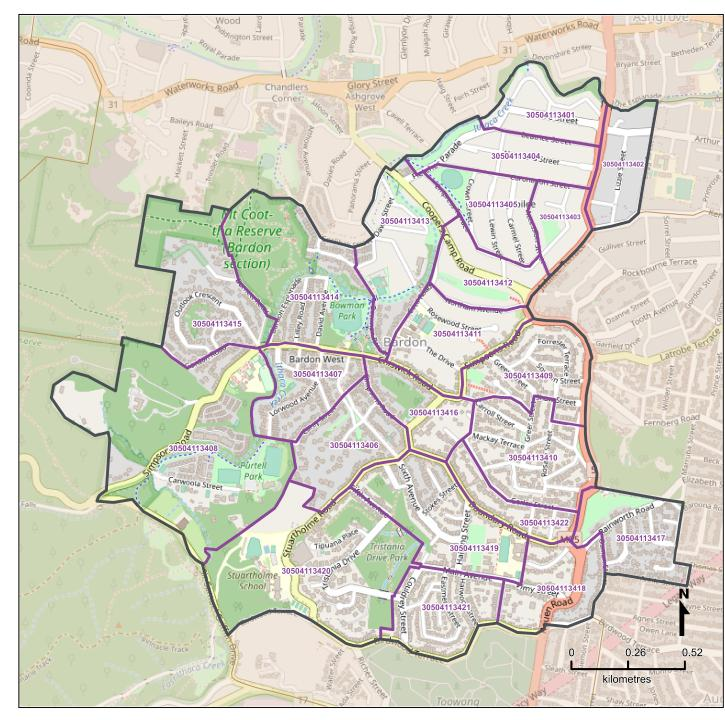
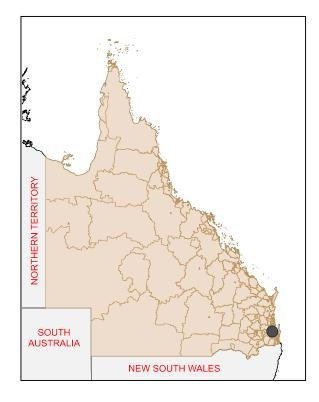
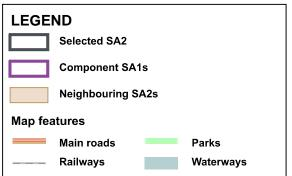
Queensland Statistical Areas, Level 1 (SA1), 2021 - SA1s within Bardon SA2







Map produced by Queensland Government's Office, Queensland Treasury https://www.ggso.gld.gov.au/geographies-maps/maps

Data sourced from ABS 1270.0.55.001 © OpenStreetMap contributors (<u>https://openstreetmap.org/</u>)

https://creativecommons.org/licenses/by/4.0

© The State of Queensland (Queensland Treasury) 2021