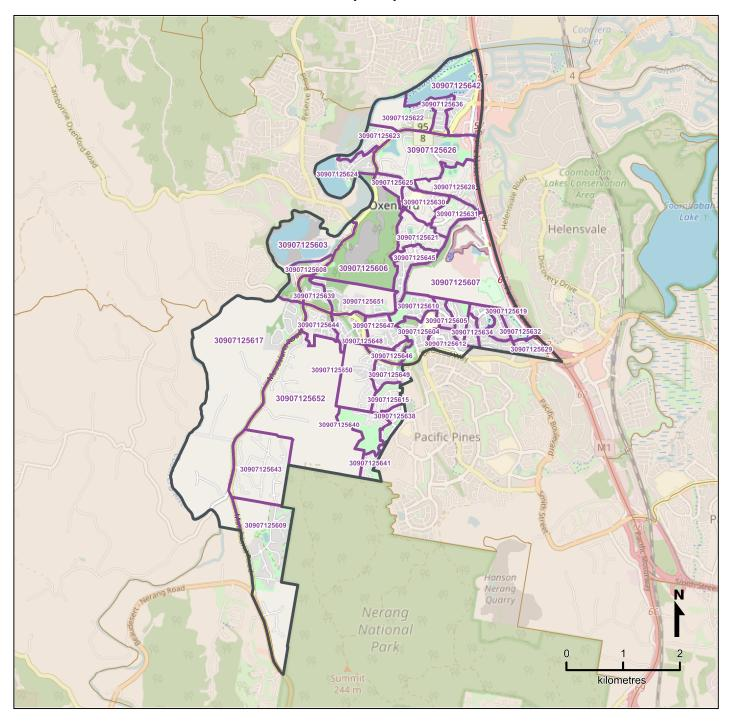
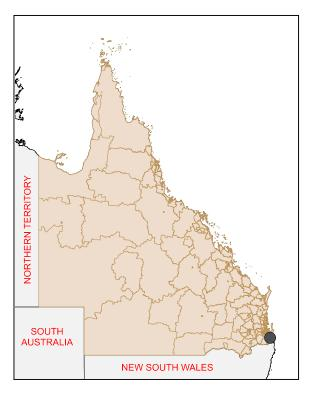
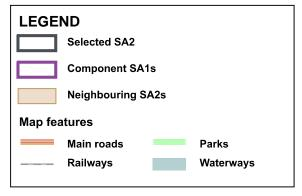
## Queensland Statistical Areas, Level 1 (SA1), 2021 - SA1s within Oxenford - Maudsland SA2







Map produced by Queensland Government's Office, Queensland Treasury

https://www.qgso.qld.gov.au/geographies-maps/maps

Data sourced from ABS 1270.0.55.001

© OpenStreetMap contributors (<a href="https://openstreetmap.org/">https://openstreetmap.org/</a>)

© 0 https://creativecommons.org/licenses/by/4.0

© The State of Queensland (Queensland Treasury) 2021