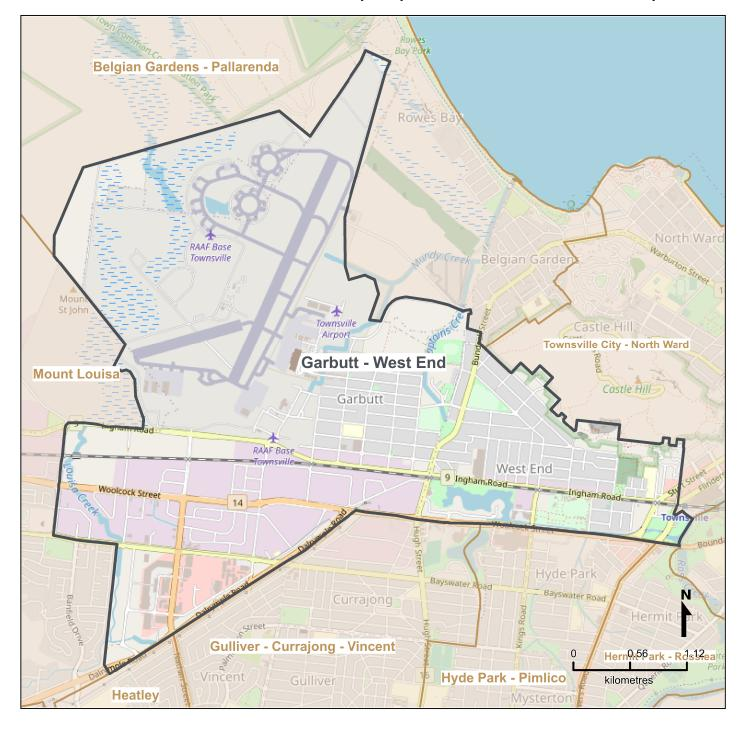
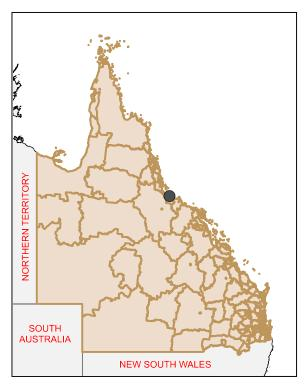
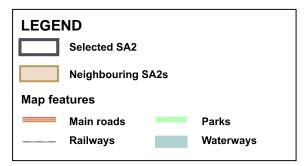
Queensland Statistical Areas, Level 2 (SA2), 2021 - Garbutt - West End (ASGS Code 318021475)







Map produced by Queensland Government's Office, Queensland Treasury

https://www.ggso.gld.gov.au/geographies-maps/maps

Data sourced from ABS 1270.0.55.001

© OpenStreetMap contributors (https://openstreetmap.org/)

https://creativecommons.org/licenses/by/4.0

© The State of Queensland (Queensland Treasury) 2021