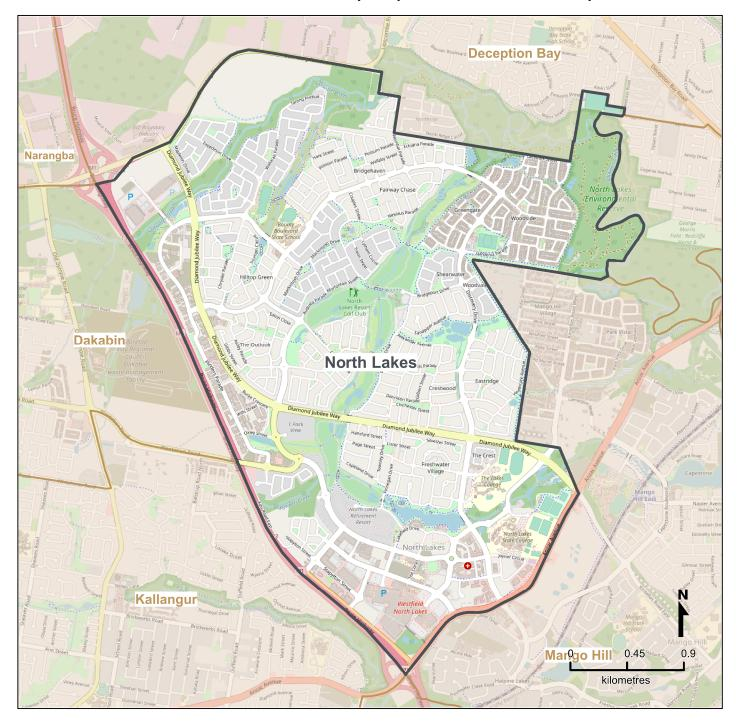
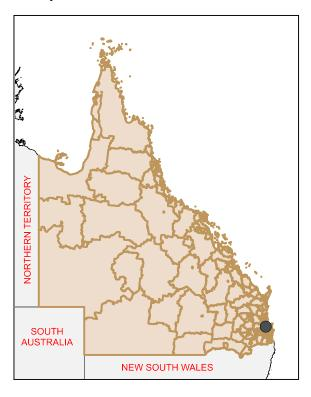
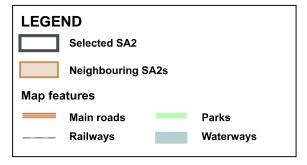
## Queensland Statistical Areas, Level 2 (SA2), 2021 - North Lakes (ASGS Code 314021579)







Map produced by Queensland Government's Office, Queensland Treasury https://www.qqso.qld.qov.au/qeoqraphies-maps/maps

Data sourced from ABS 1270.0.55.001

© OpenStreetMap contributors (https://openstreetmap.org/)

https://creativecommons.org/licenses/by/4.0

© The State of Queensland (Queensland Treasury) 2021