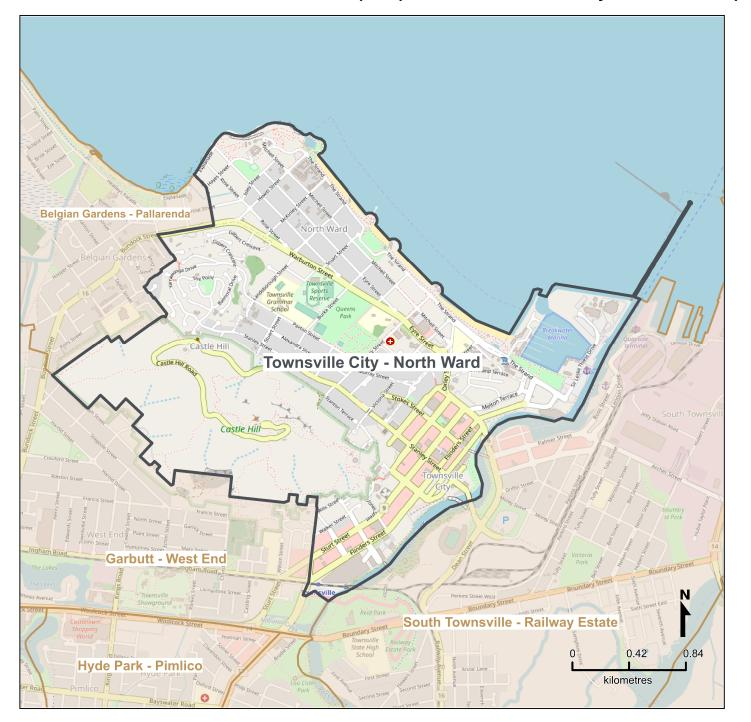
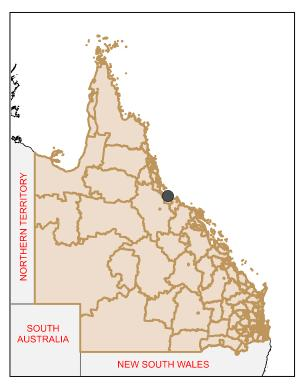
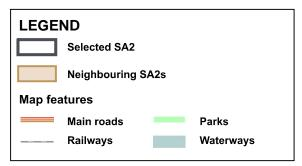
## Queensland Statistical Areas, Level 2 (SA2), 2021 - Townsville City - North Ward (ASGS Code 318021490)







Map produced by Queensland Government's Office, Queensland Treasury

https://www.qgso.qld.gov.au/geographies-maps/maps

Data sourced from ABS 1270.0.55.001

© OpenStreetMap contributors (<a href="https://openstreetmap.org/">https://openstreetmap.org/</a>)

https://creativecommons.org/licenses/by/4.0

© The State of Queensland (Queensland Treasury) 2021