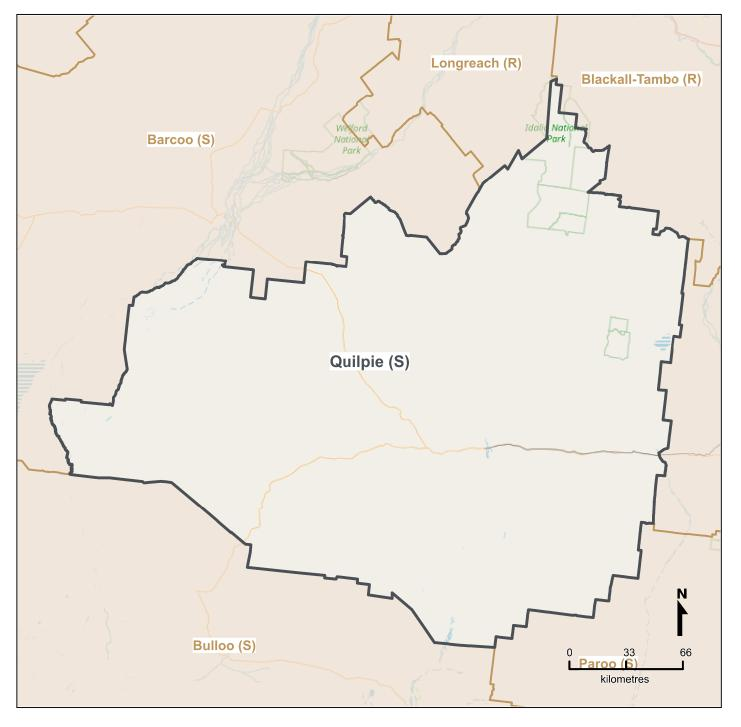
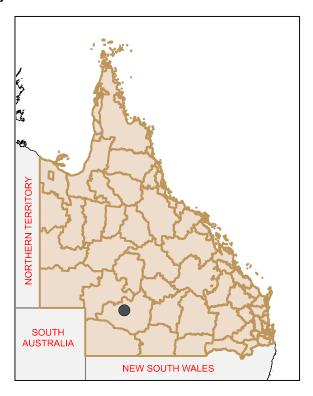

## Queensland Local Government Areas (LGA), 2021 - Quilpie (S) (ASGS Code 36150)







Map produced by Queensland Government's Office, Queensland Treasury https://www.qqso.qld.qov.au/qeoqraphies-maps/maps

Data sourced from ABS 1270.0.55.003

© OpenStreetMap contributors (<a href="https://openstreetmap.org/">https://openstreetmap.org/</a>)

https://creativecommons.org/licenses/by/4.0

© The State of Queensland (Queensland Treasury) 2021