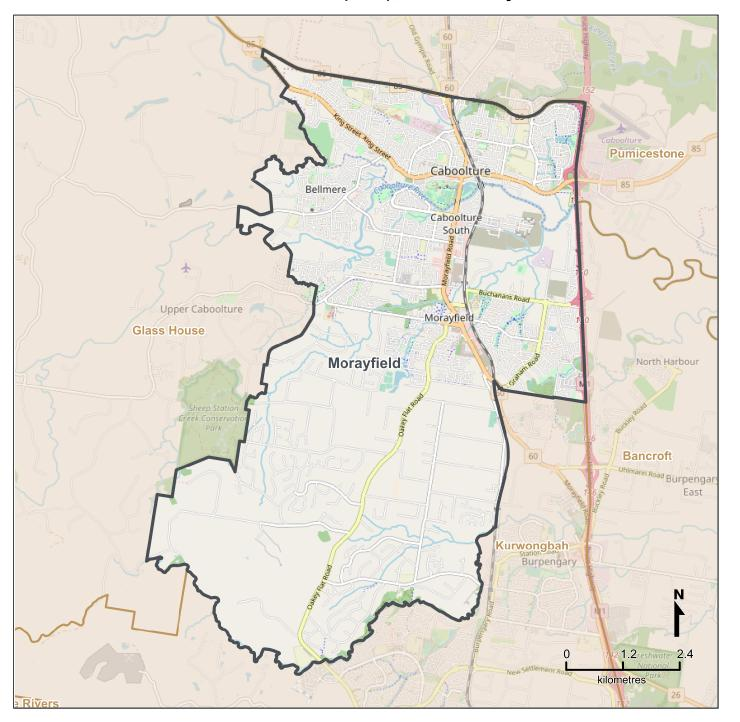
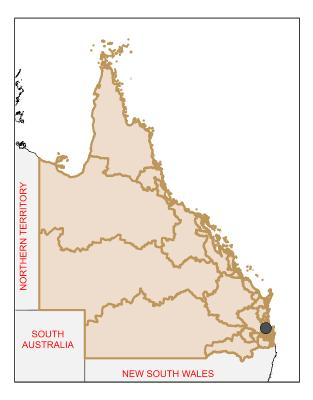
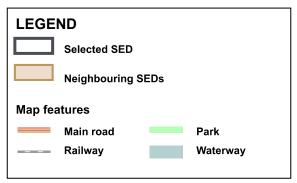
Queensland State Electoral Districts (SED), 2017 - Morayfield







Map produced by Queensland Government Statistician's Office, Queensland Treasury (http://www.qgso.qld.gov.au/products/maps/). Maps sourced from Electoral Commission Queensland.

© OpenStreetMap contributors (http://openstreetmap.org/)

http://creativecommons.org/licenses/by/4.0

© The State of Queensland (Queensland Treasury) 2018